\\VHB\PROJ\WHITEPLAINS\29011.00 APWAN\CAD\LD\PLANSET\MDP\29011.00-MDP_U2_WATER

MAINTENANCE FACILITY

- SOUTH ENTRANCE

Legend



WATER SYSTEM PRESSURE WATER MAINS POTABLE WATER SUPPLY WELL

PROPERTY LINE

PROPOSED LOT LINE ADJUSTMENT PROPOSED EASEMENT

GOLF COURSE DESIGNERS:

Silo Ridge Ventures, LLC

ARCHITECTS, PLANNERS, LANDSCAPE

HART HOWERTON

10 East 40th Street New York, NY 10016 Tel: 212 683 5631 Fax: 212 481 3768 E-mail: NY@harthowerton.com

Amenia, New York 12501 845.373.8020

5021 Route 44

ARCHITECTS:

401 N. Main St., Ste. 400 Hendersonville, North Carolina 28792 828.693.0052 • FAX 828.693.0071



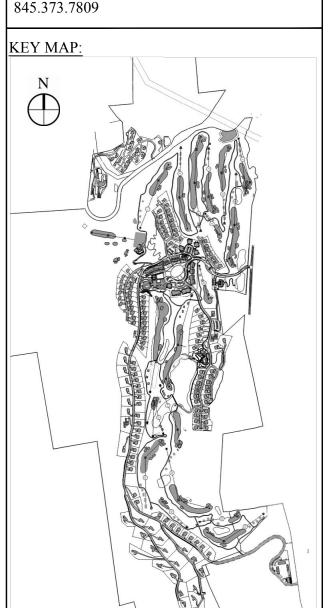
Engineering, Surveying & Landscape Architecture, PC

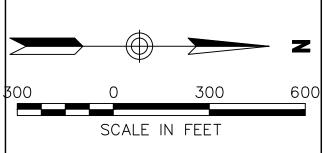
Transportation
Land Development Environmental Services 50 Main Street, Suite 360 White Plains, New York 10606 914.467.6600 • FAX 914.761.3759

WASTEWATER AND WATER DESIGN:

CEDARWOOD ENGINEERING SERVICES, PLLC CIVIL & ENVIRONMENTAL ENGINEERING 8-12 Dietz St., Suite 303 Oneonta, NY 607.432.8073 248 Main St., PO Box 203 North Creek, NY 518.251.5160

PROJECT SURVEYOR: Kirk K. Horton, Land Surveyor NYS License No. 049954 9 Broadway Amenia, New York 12501 845.373.7809





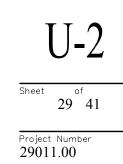
PER TOWN COMMENTS 1/8/15 ACD PER TOWN COMMENTS

ote March 3, 2014 le As Shown Silo Ridge Resort Community

Master Development Plan
4651 Route 22 Amenia, New York

Amended Special Use Permit/ Master Development Plan Approval
Not Issued for Construction

Overall Water Supply System Master Plan



29011.00-MDP_U2_WATER.DWG

Drawing Number

